

## Somerset County Council Highways

## Highways Maintenance Programme

## 2022/23



www.somerset.gov.uk

Improving Lives



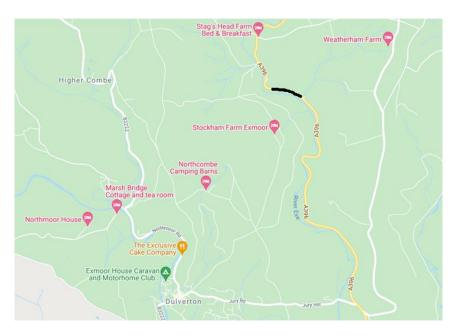
Road	Town	Postcode	Treatment	Length (m)	Date	Duration
A396 Bridgetown	Brompton Regis	TA22 9LH	Earthworks	90	02/2023	30 days
A396 Timberscombe to Cutcombe Hill	Cutcombe	TA24 7UH	Earthworks	40	08/2022	20 days
B3222 Jury Rd (Great Meadow)	Dulverton	TA22 9DJ	Footways	145	04/2022	3 days
Wellshead Ln	Exford	TA24 7NL	Local Drainage	N/A	03/2022	3 days
Dennington Ln	Brushford	TA22 9RT	Surface Dressing	2080	Summer 2022	1 day
Nightcott Ln	Brushford	TA22 9RT	Surface Dressing	270	Summer 2022	1 day
Armoor Ln	Exton	TA24 7BY	Surface Dressing	3480	Summer 2022	1 day
Ash Ln	Winsford	TA24 7JE	Surface Dressing	4700	Summer 2022	1 day
Howton Ln	Winsford	TA24 7JE	Surface Dressing	825	Summer 2022	1 day
Upcott Ln	Winsford	TA24 7HW	Surface Dressing	1420	Summer 2022	1 day

With the exception to the B3222 Jury Rd Footway Scheme not requiring a diversion route, it should be noted that diversion routes are nominated on a like-for-like basis. Where Somerset County Council will provide route guidance, we cannot guarantee that they will be followed. There are existing HGV embargoes on several roads in the Exmoor area which can be found on https://One.Network

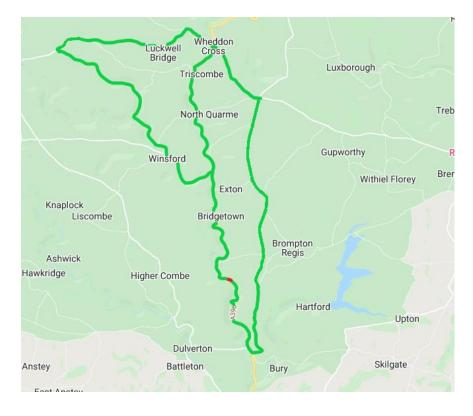


## **EARTHWORKS SCHEMES**

A396 Bridgetown to Exbridge Road – Road Closure – Edge Loss

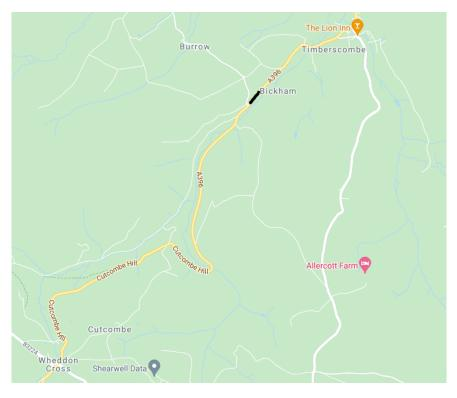


Diversion route for A396 Bridgetown to Exbridge Road



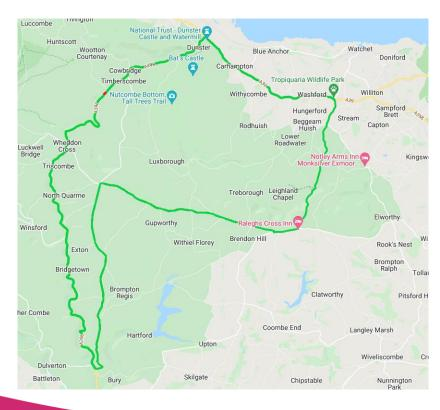
Improving Lives





#### A396 Timberscombe to Cutcombe Hill – Road Closure – Gabion basket and rail recon

#### Diversion route for A396 Timberscombe to Cutcombe Hill



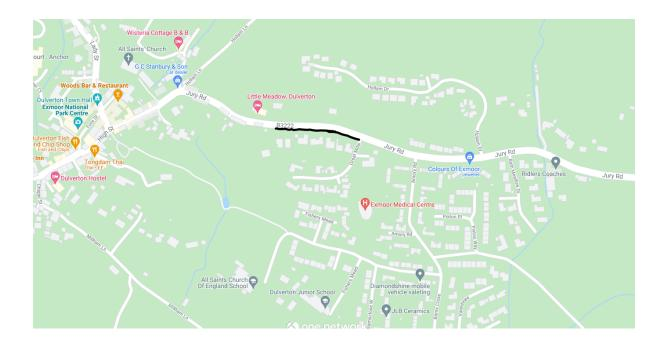
Improving Lives



## **FOOTWAYS SCHEMES**

B3222 Jury Road, Dulverton – Traffic Signals



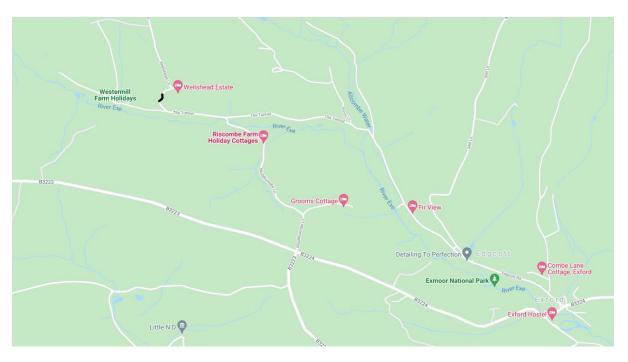






## **DRAINAGE SCHEMES**

Wellshead Lane, Exton - Road Closure - New Gully



#### Diversion Route for Wellshead Lane, Exton



Improving Lives



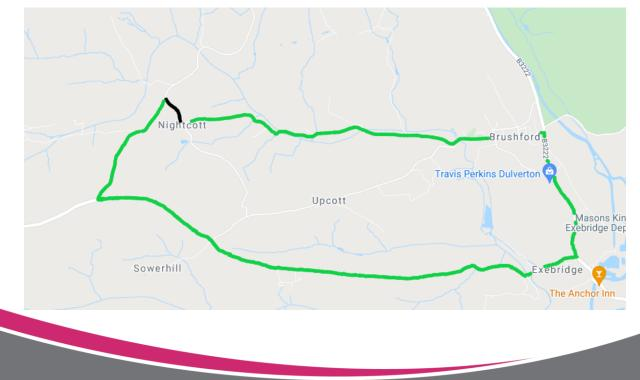
## SURFACE DRESSING SCHEMES

Note that all detailed Surface Dressing locations will undergo prep works prior to the Surfacing Scheme in the Summer. Please check <u>https://one.network</u> for up to date information.

Dennington Lane, Brushford



#### Diversion Route for Dennington Lane, Brushford



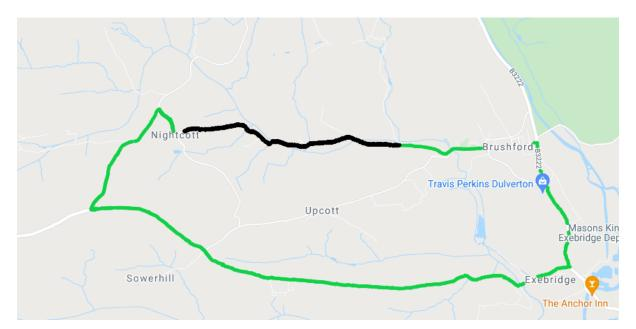
Improving Lives



## Nighteott Nighteott Upcott Sowerhill Nighteott Upcott Nasons Kin Exebridge Der Exebridge Der

#### Nightcott Lane, Brushford

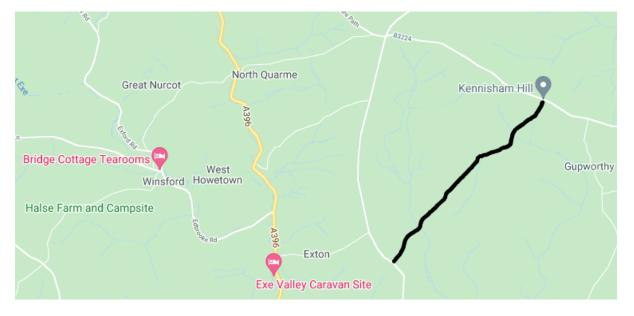
#### Diversion Route for Nightcott Lane, Brushford







#### Armoor Lane, Exton



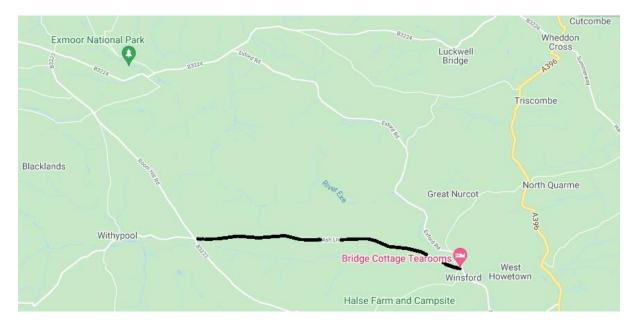
#### Diversion Route for Armoor Lane, Exton





Improving Lives





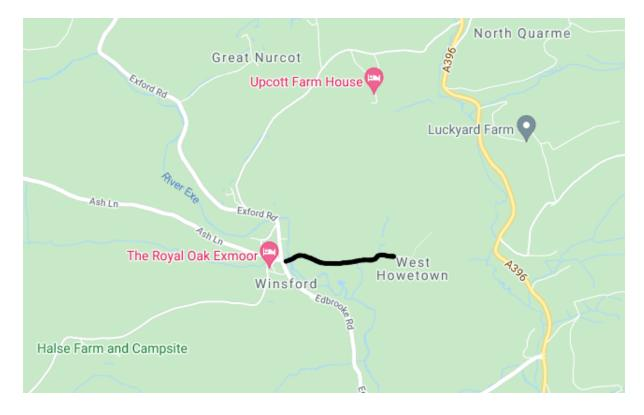
#### Ash Lane, Winsford

#### Diversion route for Ash Lane, Winsford









#### Howton Lane, Winsford - No diversion route available





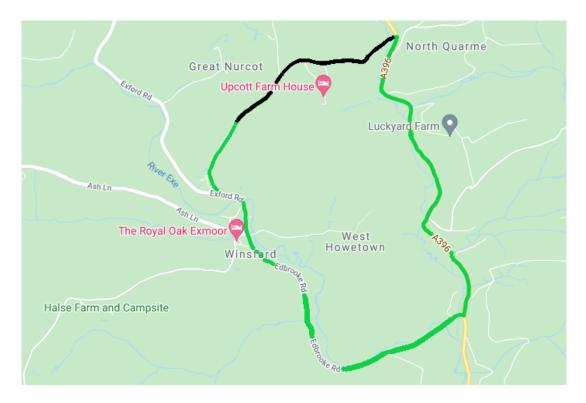
# Great Nurcot Upcott Farm House Ash Ln Ash Ln Halse Farm and Campsite

#### Upcott Lane, Winsford

Diversion route for Upcott Lane, Winsford







## **Routine and Environmental Maintenance Works** Verge Maintenance/ Grass & Hedge Cutting

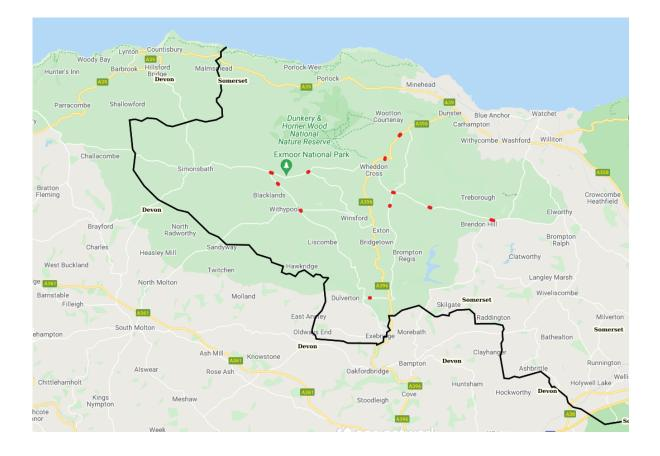
All grass cutting commences in May of each year prioritising the busiest routes with first cuts in May and second cuts in August. Hedge trimming should be noted as majority privately owned, but we do welcome concerns through our report function at <a href="http://www.somerset.gov.uk/roads-parking-and-transport/problems-on-the-road/report-an-overgrown-verge-or-hedge-on-the-road/">http://www.somerset.gov.uk/roads-parking-and-transport/problems-on-the-road/report-an-overgrown-verge-or-hedge-on-the-road/</a> Where it is planned, it is conducted between October and December outside of nesting seasons.

Detailed below is the junction visibility splay cutting which aligns with the grass cutting maintenance scheme prioritising busier junctions to begin with.



Improving Lives





#### Verge maintenance location table

CLASS	LABEL	ROADNAME	PARISH	DISTRICT
А	A396/240	Timberscombe To Cutcombe Hill	Timberscombe Cp	West Somerset
В	B3222/160	Fore Street To Machine Cross	Dulverton Cp	West Somerset
В	B3223/150	Spires Cross To Comers Cross	Winsford Cp	West Somerset
В	B3223/170	Room Hill Road To White Cross	Exford Cp	West Somerset
В	B3223/210	Exford To Simonsbath Road	Exford Cp	West Somerset
В	B3224/340	Blagdon Lane To Round House Cross	Brompton Regis Cp	West Somerset
В	B3224/360	Heathpoult Cross To Goosemoor Cross	Luxborough Cp	West Somerset
В	B3224/440	Exford To Wheddon Cross Road	Cutcombe Cp	West Somerset
В	B3224/460	Exford To Simonsbath Road	Exford Cp	West Somerset
С	T3554/50	Vinnicombe Straight	Exton Cp	West Somerset
D	U3570/30	Ashwell Lane	Cutcombe Cp	West Somerset

Improving Lives



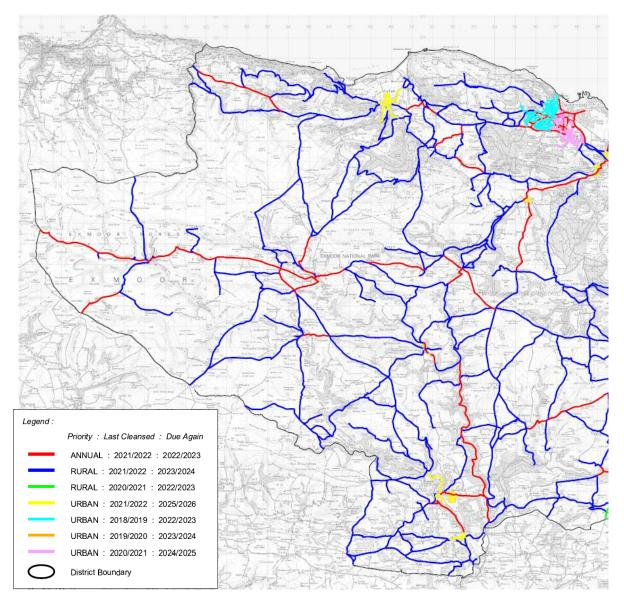
I	В	B3190/170	Beulah Chapel to Robbery Gate	Brompton Regis Cp	West Somerset
	D	03130/1/0	bedian enaper to hobbery date	Drompton negis ep	West Somerset

## **Somerset Rivers Authority (SRA) Maintenance Works** Gully Rounds



Improving Lives





#### **Silt Traps**

There are no detailed Silt Traps within the Exmoor area.

#### **Trash Screens**

There is one Trash Screen located within the Exmoor area that undergoes an annual clearing located on Burrow Road near Kersham Hill.

## Improving Lives



## **Other Maintenance**

It should be noted that the below programmes are planned on an annual basis using the surveys conducted from the previous year. Forming a reactive scheme.

#### **Highway Lighting**

Exmoor area has no identified requirement for Highway Lighting in the next financial year

#### **Signals Recovery**

No permanent traffic lights require planned maintenance in the next year.

#### Signage

Signage is a reactive programme. There is no detailed programme to identify maintenance unless encompassed in the above Small Improvements Schemes.

#### **Road Marking and Studs**

Most commonly tied in with the carriageway works within Resurfacing and Surface Dressing, marking and studs are again reactive based on a reflectivity scored survey conducted in April of each year and programmed accordingly.

#### **Structures**

Structures have no planned maintenance works within the Exmoor area for the next year. Annual Surveys provide the data to programme each year.

#### **Rights of Way**

The County Council delegates the majority of Rights of Way maintenance activity to Exmoor National Park Authority (ENPA). ENPA have a vegetation clearance programme and a capital works programme. If more information is required regarding these programmes, then please e-mail <u>access@exmoor-nationalpark.gov.uk</u>

## Improving Lives



#### **Winter Service**

Primary Gritting routes are detailed below in purple, for your immediate locality, you can use <u>https://one.network/</u> and select the 'Driver Information/ Winter Gritting Routes' layer on the top left.



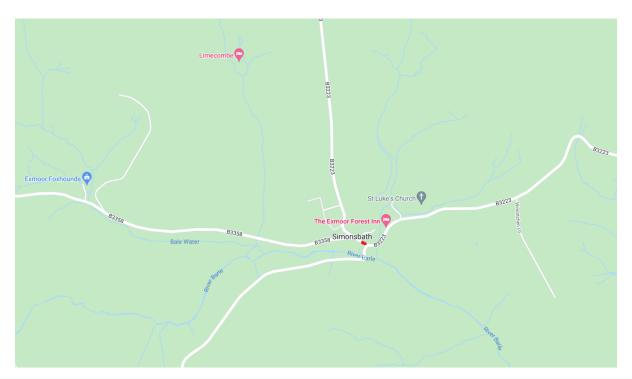




## **Small Improvement Schemes**

Simonsbath Pedestrian Safety Scheme

Investigations were carried out in 2019 in readiness. Final designs are currently under consideration.



All countywide planned schemes can be found at the <u>Small Improvement Schemes –</u> <u>directory (somerset.gov.uk)</u>



Improving Lives



## Additional work to be conducted by Statutory Undertakers

Contractor	Location	Start	Finish	Traffic Management
Openreach	B3224 Dunkery Rd, Wheddon Cross	14/03	27/03	Road Closure
Openreach	B3224 Dunkery Rd, Wheddon Cross	14/03	27/03	3-way Signals
Openreach	Ash Ln, Winsford	16/03	16/03	Road Closure
Openreach	Hele Manor Ln, Exebridge	21/03	30/03	Road Closure
Openreach	B3224 Tabbits Steep, Exford	04/04	06/04	Two-way Signals
Openreach	Dyehouse Ln, Brompton Regis	04/04	18/04	Road Closure
Openreach	Frogwell Cross to Skilgate, Dulverton	11/04	22/04	Road Closure
Openreach	Northcombe Ln, Dulverton	27/04	06/05	Road Closure
Openreach	Exford Rd, Exford	03/05	09/05	Road Closure
Openreach	B3224 Luckwell Bridge, Exford	06/05	06/05	Two-way Signals
Openreach	Lady St., Dulverton	06/06	10/06	Road Closure

At the time of writing, Openreach were the only Statutory Undertaker to have Permit applications for the next 12 months within the Exmoor area. It is worth noting that there is crossover with diversion routes authorised by Devon County Council and the above detailed are those under Somerset County Council authority.



Improving Lives